# ASSESSING THE HEAVY METALS BIOACCUMULATION OF *Pinus brutia* TEN. URBAN TREE IN DUHOK, KURDISTAN REGION OF IRAQ

**D**IREEN **J.M. A**LBEYBONI<sup>\*</sup> and **S**AMI **M.A. Y**OUSSEF<sup>\*\*</sup>

<sup>\*\*</sup>Dept. of ,Forestry, College of Agriculture, University of Duhok, Kurdistan Region-Iraq. \*\* Dept. of ,Recreation and Ecotourism, College of Agriculture, University of Duhok, Kurdistan Region-Iraq.

(Received: March 18, 2019; Accepted for Publication: July 1, 2019)

#### ABSTRACT

Worldwide modern urbanization generates with a wide range of environmental challenges affecting adversely on human health and well-being such as emission of air pollutant particles. Nowadays in Kurdistan Region context, most cities are in a rapid urban development, thus they eventually effect on the urban environment quality through raising the level of air pollution. Furthermore, both scientific communities and political decision-makers have taken a little attention to the role of trees as heavy metal bioindicators of air pollution. Therefore, the main goal of the present study is to assess both how the heavy metals are spatially distributed within different urban areas and emphasize on the important role of the urban forest in improving human health in Duhok province. The current study evaluates the bioaccumulation of some heavy metals (lead, cadmium and copper) by urban tree leaves (Pinus brutia) that are randomly distributed. Localities have been selected according to the following categories: city Centre, highways, peri-urban areas, and natural areas. For the determination of heavy metals bioaccumulation in both soil and leaves the protocol of (Martens & Lindsay, 1990) were followed. The results highlighted that the Pine tree is a successful bioaccumulator for heavy metals in Duhok urban areas. Moreover, the tree leaves take up and accumulate more heavy metals than soil. It was also shown an elevated levels of heavy metals in both soil and plant leaves with the increase in urbanization and crowdedness. Interestingly, the heavy metals investigated in tree species and soil were above the safe ranges in most urbanized locations, particularly in highway and city center. In this regard, the green spaces in general and safety greenbelt in particular should become an essential part in any urban design. However, more studies and investigations are required to show the effectiveness of other tree species as bioaccumulators in order to provide them in our urban areas to accumulate heavy metals and minimize the level of air pollution in Duhok city.

KEYWORDS: Urban planning, Greenspace, Pinus brutia, Safety greenbelt, Bioindicator, Heavy metals.

#### **1. INTRODUCTION**

Urban forestry has been emerged in the developing world in response to advocate the important role of trees as a critical part of the urban infrastructure, as well as to reduce the pressure growing lately on green urban areas (Konijnendijk & Gauthier, 2006; Konijnendijk, 2018). Previously, greeneries urban were mainly considered as aesthetic element s, although nowadays they are known for their functional roles in various aspects i.e. positive impact on the environment as well as providing social and economic benefits (Helm, 2002; Nilsson et al., 2001). In the current conditions, the urban vegetation is a vital component of urban ecosystems for enhancing the quality of life, health and well-being of citizens, climate regulation, protecting urban wildlife, recreational activities, community involvement, initiatives and actions (Dadvand *et al.*, 2012; Rouquette *et al.*, 2013; Weber *et al.*, 2014; Hernandez, *et al.*, 2018).

Over the last few decades, the human population in urban areas has rapidly increased, and as a consequence, the green areas are converted to buildings and infrastructures (Nilsson et al., 2001). As urban areas expand the role of trees in improving the quality of environment becomes more important (Nowak, 2006). In this context, urbanized areas are experiencing higher air and heavy metal pollution as compared to undeveloped areas (Muller et al., 2010; Miller, et al., 2015). The quality of an urban environment is directly affected by atmospheric pollution, which constitutes one of the major problems to human health (Miller et al., 2015). In modern urbanization, the motor vehicle traffic is one of the main leading causes of air pollution besides the industrialization (Lombi et al., 2001; Dogan et al., 2014; Akhtar & Palagiano, 2018; Rajé et al., 2018). Among these air pollutant elements, heavy metals are omnipresent pollutants

and the most dangerous and significant source of air pollution in urban areas (Herath, et al., 2018; Pulford & Watson, 2003; Viippola et al., 2018). metals These heavy constitute а verv heterogeneous functional group of elements (Rajeswari & Sailaja, 2014; Gjorgieva, 2018). From toxicity standpoint, the heavy metals (particularly, lead, arsenic, cadmium, chromium and mercury) have caused acute and chronic poisoning exposure to human health as well as to micro- and macro-organisms as well (Järup, 2003; Popescu, 2011; Tchounwou et al., 2012; Rajeswari & Sailaja, 2014; Mahurpawar, 2015; Gjorgieva, 2018).

In an urban environment, the greening landscapes contributes significantly to human health improvement and well-being (Clark et al., 1997; Pauleit, 2003; Hernandez et al., 2018), and thus should be an integrated part of a city's infrastructure (Wolf, 2003; Young, 2011; Salbitano et al., 2016; Bianconi & Filippucci, 2019). However, the unceasing increases on human population demography often lead to uncontrolled urban expansion and generate serious air pollution problems in cities (Harish, 2012). By way of illustration, Iraq has challenged big issues in environmental pollution due to the production of numerous amount of pollutants (Jassim et al., 2014). They reported that the number of vehicles has risen from 2007 to 2013 by 437%, which was accompanied by an increase in the emitted amount of daily pollutants (Jassim et al., 2014). In Kurdistan Region, the cities of are in a vast urban development (Kurdistan Regional Government, Ministry of Planning, 2012; Jassim et al., 2013) with an dramatic increase in air pollution from 2012 to 2016 due to an increase in number of automobile by 38% as well as in the quantity of mass particulate by 53% (Jassim, 2019). Despite of the recent worldwide progress on the important role of urban green area, however, both scientific communities and political decision-makers have paid a little attention to higher plants role as bioaccumulators to reduce the heavy metal air pollution in Kurdistan Region (Amjadian et al., 2016; Janger, 2012; Khorshid & Thiele-Bruhn, 2016). Therefore, the objectives of this paper are to (i) assess the effectiveness of tree leaves as bioindicators of heavy metal pollution in urban areas of Duhok city correlated to the environment quality and human health; (ii) the concentration of deposited heavy metal elements from roadsides at different city categories. An evaluation of the necessity to the formation of "green safe belt" from roads as it will be of great importance to be implemented in future urban planning design.

#### 2. MATERIALS AND METHODS 2.1. Study area

This study was carried out in urban areas throughout Duhok city in the north of Kurdistan Region of Iraq (N 36° 52′ 03″ E 42° 59′ 34″). Duhok city is situated on 430-540 m above sea level (asl) covering about 107 km<sup>2</sup> (Mohammed, 2013). Currently, Duhok population is approximately about 1,133,627 inhabitants (NCCI, 2015) which multicultural and consist of multiethnic communities (Mohammed, 2013). It poses a strategic location and an intercultural exchange center, since it locates at the junction of Iraqi, Syrian and Turkish borders (Mustafa, et al., 2012). From a landscape structure standpoint, this remarkable city is within a valley bordered by two chains of foothills i.e. Bekher from West and Zawa from East (Duhok Governorate Urban Planning Directorate, 2007; Mustafa et al., 2012; Omer, 2015). From a climatological standpoint, Duhok has a Mediterranean climate cold and raining in winter while warm and dry in summer (Muhamed, H., et al., 2018). The temperature starts to increase gradually until reaches the highest degree, up to (37.5 °C) during July (Mohammed, 2013; Muhamed, H. et al., 2018). Its geographical location between the Mediterranean, Irano-Anatolian, Caucasian, and Mesopotamian semiarid region of the city is the main reason for the temperature degree contrast. Although northern and north-west wind is the dominant wind in the area, but the direction changes toward the southeast (Mustafa et al., 2012; Mohammed, 2013).

# 2.2 .Study species Pinus brutia Ten.

Tree species is well-known example for their effective uses as a bioindicator of environmental pollution in urban areas (Markert, 1995; Aksoy et al., 2000; Sawidis et al., 2001; Pulford & Watson, 2003; Dadea et al., 2016). In this research study, the native tree species Pinus brutia has been used in the field experiment. It is the only native pine tree species in Kurdistan Region of Iraq (Townsend & Guest, 1966). It forms a small natural pine forest from Zawita to Atrush town, representing a relict boundary of the southern limits of the species distribution in the eastern Mediterranean region (Shahbaz, 2010). It has a well natural regeneration percentage in the open canopy and/or with dense litter (Muhamed et al.,2018). Nevertheless, the Zawita natural forest is affected by significant anthropogenic activities leading to denuded large areas of the natural forest. Zawita pine is one of the most well-adapted tree species to the Mediterranean-type climate such as Duhok city climate; it is an obligate seeder, a lightdemanding species, tolerant to drought and poor soils (Abido, 1982). Zawita pine has been expansively planted in Kurdistan region and even outside its natural distribution all over Iraq for the purpose of urban revegetation such as roadsides, public parks, and urban gardens establishment.

## 2.3. Sample surveying

Toward achieving the objectives and goals being placed, a number of locations have been selected mainly according to traffic pollution gradient (taking into consideration the degree of traffic jam and car congestion) within Duhok governorate. Therefore, samples were taken from the city center, highways (Malta highway and Shindukha highway), peri-urban and from controlled areas (areas almost devoted from cars and other anthropogenic pollutant sources). Consequently, eighteen locations Figure 3 were selected on Duhok city map which represents all urban and a peri-urban areas of the city. They were localized as follow: four locations on Shindukha highway, three on Malta highway, four at periurban area, three from the center of the city and four were taken from controlled areas.

# 2.4. Samples collection, laboratory analysis of plant and soil samples for determination of heavy metals Bioaccumulation

The samples were taken from both leaves of *P. brutia* trees and from the soil at the same point during May 2018 in both Duhok city and the controlled areas (Zawita, Swaratuka, Bablo and Sharya). Leaves (Needles) of *P. brutia* were collected from five branches of each tree from a side facing the street; while the soil samples were taken at least from three points under the selected trees at (0-20 cm) after cleaning the surface from wastes and litters. The samples were kept in plastic

bags, and field required information (e.g. date, location, longitude, latitude, etc.) were written on the bags. Then, all samples were taken to the laboratory of the Environment Directorate of Duhok city for analysis. All the samples were documented and numbered according to their environmental conditions as well as their locations. Knowing that for soil and leaves preparation and analyses the protocol of (Martens & Lindsay, 1990) were followed. Leaves were washed with tap water then with distilled water. After washing, the leaves were placed in the oven at (60 °C) for 48 hours. Thereafter, the dried leaves grinded with grinding machine to soft powder and stored in clean baby jars. In parallel, the soil samples were dried at room temperature, while, samples with moisture content were placed in the oven overnight at  $60^{\circ}$ C. All soil samples were sieved by a mesh sized 2 mm. Furthermore, they were grinded and turned to a soft powder by the grinder and stored in clean baby jars.

The digestion of the leaves and soil is very similar, and the heavy metals analysis process was followed the procedure used by (Martens & Lindsay, 1990): 0.5 gram of dried and powdered of each sample were placed in a volumetric flask; then 5 mL of concentrated H2SO4 for leaves samples and 3 mL of concentrated HNO3 for soil samples were added and swirled carefully; the flask were placed on the hot plate, and then after the glass funnel was installed on the neck of the flask inside the digestion apparatus. The temperature was slowly increased up to (145 C°) for 1 hour. After that adding 5 mL of tri-acid mixtures (Mix grade concentration HNO 3 and HClO 4 in 9:4 ratios) heated to  $(240 \text{ C}^{\circ})$  for 1 hour as well. The samples were left to cool down in the laminar air flow. Then, filtered through Whatman No. 42 filter paper and the volume were brought to 50 ML by deionized water. Lead, Cadmium and Copper were determined by Atomic Absorption Spectrophotometer

The calculation was made according to the following equation: (Martens & Lindsay, 1990)

Trace elemental (ppm) = ppm Trace elemental (from calibration curve) $\times$ V/Wt			
Where: $V = Total volume of the plant digest (mL); Wt= Weight of dry plant (g)$			

# 2.5. Heavy Metals

#### 2.5.1. Lead (Pb)

Lead is a naturally occurring bluish-grey lustrous metal (Tchounwou *et al.*, 2012; Zhou *et al.*, 2019). It is one of the most widely distributed

trace metals (Das *et al.*, 2018), nowadays most of the presented lead is due to anthropogenic activities e.g. agriculture, industry, leaded gasoline domestic applications (Tchounwou *et al.*, 2012; Zhou *et al.*, 2019). However, lead has no confirmed biological roles but its toxicological manifestations are well known via the accumulation in both individuals and the whole food chains (Flora *et al.*, 2012; Fahr, *et al.*, 2013; Al-Fartusie & Mohssan, 2017). As a result, it affects different organs in the human body (ATSDR, 2017) e.g. liver, kidneys, reproductive system, endocrine system, central nervous system and hematopoietic system.

# 2.5.2. Cadmium (Cd)

It is a silver- white, lustrous, very soft metal, naturally occurs in the earth's crust (EPA, 2000; WHO, 2000; Orisakwe, 2012; Sharma et al., 2015). In addition, Cadmium found in ores containing lead, copper and zinc (Bernhoft, 2013; Sharma et al., 2015). It's usually used in different industrial and agricultural activities (WHO, 2000; Järup & Åkesson, 2009; Tchounwou et al., 2012; Bernhoft, 2013). Cadmium is considered a highly soluble metal making it more readily absorbed by plants and accumulates in edible parts (Farid, 2015). Furthermore, human exposure is whether by inhalation and cigarette smoke or ingestion of food, working in cadmium-contaminated places and eating contaminated foods (EPA, 2000; Maret & Moulis, 2013). The bioaccumulation of cadmium in the human body causes acute and chronic intoxications due to biomagnification (Hayes, 2007; Polykretis et al., 2019).

#### 2.5.3. Copper (Cu)

It is a reddish-brown metal, resistance to ductility, corrosion, and malleability. It presents in the earth crust and occurs naturally in air, food, soil, water and rocks (Bull, 2010). It is an essential and widely used material by living organisms, yet it's toxic like all heavy metals (Gjorgieva et al., 2010). Currently, it's applied in agriculture (Xiong et al., 2010) and industries in several countries (Han et al., 2006). It spreads in the environment by human activities and natural sources like wind-blown dust, volcanoes, forest fire, decaying vegetation and sea spray (Bhavani & Sujatha, 2014). However, Copper does not break down in the ecosystem but it mainly accumulates in animal and plant bodies when found in soil (Angelova et al., 2010). As a result, plant diversity is relatively low near copperdisposing sources. The harmful effects of copper vary due to the way and amount of exposure (Bull, 2010). High exposure of copper to human can damage the kidneys and liver (Mahurpawar, 2015). 2.6. Statistical analysis

In this project study, the data has been analyzed by using R software computer program (R Development Core Team, 2018). To determine the significance of the differences between localities, categories, and sites Student-Newman-Keuls (SNK) statistical tests have been performed, comparing heavy metal contents at different localities. This statistical test (SNK) is derived from Tukey but it finds more differences for comparisons under consideration. The level by alpha default was 5%.

# **3. RESULTS AND DISCUSSION 3.2. Bioaccumulation of heavy metals by** *P. brutia* and soil in Duhok city

The current study supports the previous research idea that both tree plants and soils in urban areas are generally polluted with heavy metals (Singh et al., 1997; Liu et al., 2007; Khan et al, 2011; ). In the current study, the concentration of three heavy metals (Pb, Cd and Cu) for P. brutia species at Highway, City center, Peri-urban and natural areas are presented in Table (1). The data for all elements show elevated levels in soil and plant leaves with an increase in urbanization and crowdedness. These findings are consistent with those of Celik et al. (2005) who found the degree of heavy metals accumulation is proportional to urbanization. In addition, recently (Janger, 2012) found high levels of heavy metals concentration in Duhok-Zakho highway. Besides the activities of industrial areas and the density of traffic in urban roadsides considered major reasons behind the elevated levels of heavy metals.

Interestingly, the results of Pb, Cd, and Cu investigated in tree species and soil were above the safe ranges (table 3 and 4) in some sites based on (Kabata-Pendias & Pendias, 2001; WHO, 1996). According to the toxicity table of Kabata-Pendias & Pendias (2001), the major samples of highway and City Center in Duhok area are above permissible levels, some of them are dramatically toxic. For peri-urban samples, the level fluctuated with low and high heavy metal levels; while most control samples are within the safe level. The obtained results (Table 2 and Figure 1& 2 a,b,c) shows surprising differences in the ratios between the urbanized areas and controlled sites. the results agreed with previous ones highlighting the urban areas are more polluted than rural and natural areas (Khattak & Jabeen, 2012; Sawidis et al., 2012; Mansour, 2014). By way of illustration, in the present study the average rate of Pb in Pine leaves was 43.6 and 42.17 ppm in CC and HW respectively that considered toxic according to the permissible range of (Kabata-Pendias & Pendias, 2001). While, the average concentration for natural and per-urban were 4.4 and 8.7 respectively (Table 2), that considered safe (Kabata-Pendias & Pendias, 2001).

The heavy metals (Pb, Cd, Cu) accumulation in leaves of Zawitta Pine and soil are shown in figure (1 & 2 and table 1 & 2). More interesting results was that P. brutia uptake the highest value of heavy metals (Pb and Cd). The overall measurement results have shown the value of Pb ranged between 2.95 and 120.75 ppm. According to (Kabata-Pendias & Pendias, 2001) research, the level of Pb in many locations considered contaminants and ranged within the toxic level. The most surprising result emerged from the data is the value of Pb in P. brutia leaves 120.75 ppm recorded on the Highway (HW2) point, followed by 73.44 ppm in city center (CC2). The highest value was found near the roadside (HW); it seems that these results are due to the nature of Pb as it is less mobile than other heavy metals (Koeppe, 1981; Orisakwe & Öztürk, 1997). In addition, the present finding support previous studies which concluded that the coniferous trees are more useful in accumulation of particulate matter (PM) than broad-leaved trees (Beckett et al., 1998; Sæbø et al., 2012; Alahabadi et al., 2017; Albeyboni, submitted 2019).

Regarding to Cadmium, the values set within 0.25 and 9.02 ppm for control and Highway areas respectively (Table 1). According to (Kabata-Pendias & Pendias, 2001) the level of Cd in almost all urban locations considered above the safe levels (Table 3). The highest value of Cd are found in a highway in the vicinity of roadside and traffic intensity followed by CC then the concentration decreases considerably at Purb (Figure 1). Cd in P. brutia for HW and CC, as the mean values are 3.57 and 3.36 ppm respectively the rate is considered high compared with Control mean value (0.43 ppm). The Cd rate obtained from the current study as the value descending from Highway to less contaminated areas were inconsistent with (Bakirdere & Yaman, 2008; Sulaiman & Hamzah, 2018). This decrease in the levels of cadmium along with the distance from the main roads shows that motor vehicle emissions play a remarkable role of fluctuation in Cd levels (Bakirdere & Yaman, 2008).

The rate of Cu in the different sites within the four categories (Control, Purb, CC, and HW) are represented in table 1. The results obtained from Pine leaves analysis show the value of Cu ranged between 6.73 and 32.76 ppm for the categories.

According to Kabata-Pendias & Pendias (2001), the safe range of Cu lays within 5-30 ppm. Based on this, the range level in trees is considered risky in some locations. The mean value of Cu in Pinus for Control, Purb, CC, and HW is 5.74, 22.15, 12.56 and 16.62 ppm respectively as shown in table 2. Consequently, most of urban locations are above the safe range and considered risky for human. These toxic level of Cu found in urban sites that characterized by traffic density and anthropogenic activities (Onder et al, 2007; Sulaiman & Hamzah, 2018; Kuklová et al., 2019). Another possible explanation for this is may return back to its natural availability as a minor trace metal in leaves ( Celik et al., 2005; Burkhead et al., 2009; Aguirre & Pilon, 2016). In fact, copper is an essential element in higher plants, 70% of the available Cu is within the plant's chloroplast as it's a cofactor for Plastocyanin (Aguirre & Pilon, 2016; Burkhead et al., 2009).

Previously, the top roadside soils also are strong bioindicators of heavy metal pollution as a result of metal emission from vehicle exhaust and settle on roadside soil (Markus & McBratney, 1996; Wilcke et al., 1998; Christoforidis & Stamatis, 2009; Devi et al., 2015). Furthermore, road wear is critical for airborne particles release from road traffic (Gustafsson, 2018). The key heavy metals Zn, Cu and Cd are resulted from tire abrasion, car components, lubricants, industrial and incinerator emissions, as well as from tear and wear of vehicles (Wilcke et al., 1998; Christoforidis & Stamatis, 2009; Devi et al., 2015). While in case of Pb the main source of it is high levels is the leaded gasoline (Christoforidis & Stamatis, 2009). In the current study, the value of Pb in plant leaves is higher than soil (Figure 1a &2a) this may be explained by the fact that uptake from soil elevate the foliar Pb concentration (Motto et al., 1970). Another possible explanation for this results is the uptake of lead by root system has been recorded in the greenhouse, while in the field experiments most uptake was demonstrated to be through the shoot system (Motto et al., 1970). Besides in a particulate form up to 75% of Pb is emitted from the exhausts of motor vehicles (Huntzicker et al., 1974; Ndiokwere, 1984). By way of illustration, the obtained results of HW found to be above the safe limits and higher than the result found in other countries according to study performed by (Farid, 2015; Ndiokwere, 1984; Onder et al., 2007).

For cadmium concentration in soil samples, the result ranged between 0.6 and 5.64 ppm for the

determined urban areas, while for control sites between 0.22 and 1.14 ppm. The concentration of Cd in urban soils in all the sites exceed their background value, and the highest mean is found in CC. The achieved data are considered toxic and highly risky, compared with the acceptable rate of Cd in soil (0.1 ppm) determined by (Alloway, 1995; Cicek & Koparal, 2004; Onder et al., 2007). In comparison with the previous study, the rate of Cd is dramatically high in the present study (Onder et al., 2007; Janger, 2012; Farid, 2015) from the obtained results the rate of Cd in CC was higher than HW, the finding is consistent with (Khan et al., 2011) which concluded that the traffic density had a small effect on the Cd concentrations in the roadside soils.

The level of Cu in HW range between 33.64 and 81.14 ppm, in CC from 55.44 to 78.87 ppm, in Purb between 34.02 and 54.81 ppm, while for control area ranges within 12.62 and 21.61 ppm. The concentration of Cu in Purb and Control were high but still within the permissible range 24-55 mg.kg <sup>1</sup>(Alloway, 1995). While, in CC and some location of HW shown elevated concentrations, above the safe range. The high levels of Cu maybe return to the nature of the soil. The reason of the copper existence in all the rocks of the earth's crust with contents differ according to the rock nature. In general, the overall Cu content in various type of soils start from traces and reach 200-250 ppm; while the average starts from 15 up to 40 ppm (Aubert & Pinta, 1977). The effect of the parent rock on the soil's copper content in total is particularly obvious (Aubert & Pinta, 1977).

## CONCLUSION

The findings of this study have a number of important implications for future practices. According to the revealed results, the Pine is an effective bioaccumulator for urban areas. Moreover, the present finding also supports previous studies which concluded that the coniferous trees are more useful in accumulation of particulate matter (PM) than broad-leaved trees (Beckett et al., 1998; Sæbø et al., 2012; Alahabadi et al., 2017; Albeyboni, Submitted 2019). Nevertheless, the coniferous tree species are often recommended for roadside plantings not (Dzierżanowski et al., 2011).

Currently, the urban green space increasingly became an essential part of urban planning and

design especially with respect to roadside planning and management.

The evidence of this study suggests that more researches are necessary for better understanding the role of urban greening as bioaccumulators in Duhok City due to the seriousness of air pollution problems and the tree effective role in mitigating the hazardous consequences. Moreover, further experimental investigations are highly needed to evaluate the capacity of other urban tree species especially the native ones within urban environments.

Acknowledgements: We are grateful to the academic staffs of college of Agriculture for their useful help on facilitation of administrative procedures. This research project was supported by College of Agriculture, University of Duhok. We are also highly grateful to the environment directory of Duhok governorate for opening their laboratories for biochemical analyses of heavy metals. We also extend our thanks to Mr. Hushank Masiha and Mr. Mohammed Hayder for proofreading of the English language.

#### **4- REFERENCES**

- Abido, M. S. (1982). Drought-tolerance comparison of Aleppo pine and Brutia pine seedlings. Retrieved from https://scholarworks.sfasu.edu/cgi/viewcontent.cgi?referer=h ttps://scholar.google.com/&httpsredir=1&article=1022&cont ext=etds
- Aguirre, G., & Pilon, M. (2016). Copper Delivery to Chloroplast Proteins and its Regulation. *Frontiers in Plant Science*, 6.
- Akhtar, R., & Palagiano, C. (2018). Climate Change and Air Pollution: An Introduction. In R. Akhtar & C. Palagiano (Eds.), *Climate Change and Air Pollution: The Impact on Human Health in Developed and Developing Countries* (pp. 3–8). https://doi.org/10.1007/978-3-319-61346-8\_1
- Aksoy, A., & Öztürk, M. A. (1997). Nerium oleander L. as a biomonitor of lead and other heavy metal pollution in Mediterranean environments. *Science of The Total Environment*, 205(2–3), 145–150.
- Aksoy, Ahmet, Sahün, U., & Duman, F. (2000). Robinia pseudoacacia L as a Posssible Biomonitor of Heavy Metal Pollution in Kayseri. 24, 6.
- Alahabadi, A., Ehrampoush, M. H., Miri, M., Ebrahimi Aval, H., Yousefzadeh, S., Ghaffari, H. R., Hosseini-Bandegharaei, A. (2017). A comparative study on capability of different tree species in accumulating heavy metals from soil and ambient air. *Chemosphere*, 172, 459–467.
- Albeyboni, D. J. (2019). Using three tree species as Bio-Indicators of Pollution in Urban Landscape Design of Duhok City-Kurdistan Region- Iraq (*Submitted*). University of Duhok, College of Agriculture, Duhok.

- Al-Fartusie, F. S., & Mohssan, S. N. (2017). Essential Trace Elements and Their Vital Roles in Human Body. *Indian Journal of Advances in Chemical Science*, 10.
- Alloway, B. J. (1995). Heavy metals in soils., (Blackie Academic and Professional: London). *Heavy Metals in Soils. Blackie* Academic and Professional, London.
- Amjadian, K., Sacchi, E., & Rastegari Mehr, M. (2016). Heavy metals (HMs) and polycyclic aromatic hydrocarbons (PAHs) in soils of different land uses in Erbil metropolis, Kurdistan Region, Iraq. *Environmental Monitoring and Assessment*, 188(11), 605.
- Angelova, V. R., Ivanova, R. V., Todorov, J. M., & Ivanov, K. I. (2010). Lead, cadmium, zinc, and copper bioavailability in the soil-plant-animal system in a polluted area. *The Scientific World Journal*, 10, 273–285.
- ATSDR. (2017). Lead Toxicity (p. 185).
- Aubert, H., & Pinta, M. (Eds.). (1977). Copper. In *Developments in* Soil Science (pp. 27–34).
- Bakirdere, S., & Yaman, M. (2008). Determination of lead, cadmium and copper in roadside soil and plants in Elazig, Turkey. *Environmental Monitoring and Assessment*, 136(1–3), 401– 410.
- Beckett, K. P., Freer-Smith, P. H., & Taylor, G. (1998). Urban woodlands: their role in reducing the effects of particulate pollution. *Environmental Pollution*, 99(3), 347–360.
- Bernhoft, R. A. (2013). Cadmium toxicity and treatment. The Scientific World Journal, 2013.
- Bhavani, P., & Sujatha, B. (2014). Impact of toxic metals leading to environmental pollution. *Journal of Chemical and Pharmaceutical Science*. (3), 3.
- Bianconi, F., & Filippucci, M. (2019). Landscape and Natural Resources: Green Infrastructure and Green Community Projects in the Umbrian Region. In *Landscape Lab* (pp. 191– 218). Springer.
- Bull, S. (2010). Copper General Information. Health Protection Agency, Version 1, 4.
- Burkhead, J. L., Reynolds, K. A. G., Abdel-Ghany, S. E., Cohu, C.
   M., & Pilon, M. (2009). Copper homeostasis. *New Phytologist*, 182(4), 799–816.
- Celik, A., Kartal, A. A., Akdoğan, A., & Kaska, Y. (2005). Determining the heavy metal pollution in Denizli (Turkey) by using Robinio pseudo-acacia L. *Environment International*, 31(1), 105–112.
- Christoforidis, A., & Stamatis, N. (2009). Heavy metal contamination in street dust and roadside soil along the major national road in Kavala's region, Greece. *Geoderma*, 151(3– 4), 257–263.
- Cicek, A., & Koparal, A. S. (2004). Accumulation of sulfur and heavy metals in soil and tree leaves sampled from the surroundings of Tunçbilek Thermal Power Plant. *Chemosphere*, 57(8), 1031–1036.
- Clark, J. R., Matheny, N. P., Cross, G., & Wake, V. (1997). A model of urban forest sustainability. *Journal of Arboriculture*, 23, 17–30.

- Dadea, C., Bacchiocchi, S. C., Rocca, N. L., Mimmo, T., Russo, A., & Zerbe, S. (2016). Heavy metal accumulation in urban soils and deciduous trees in the City of Bolzano, N Italy. *Landscape Research and Nature Conservation*, 15, 8.
- Dadvand, P., de Nazelle, A., Triguero-Mas, M., Schembari, A., Cirach, M., Amoly, E., Nieuwenhuijsen, M. (2012).
   Surrounding greenness and exposure to air pollution during pregnancy: an analysis of personal monitoring data. *Environmental Health Perspectives*, 120(9), 1286.
- Das, R., Bin Mohamed Mohtar, A. T., Rakshit, D., Shome, D., & Wang, X. (2018). Sources of atmospheric lead (Pb) in and around an Indian megacity. *Atmospheric Environment*, 193, 57–65.
- Devi, U., Hoque, R. R., & Sarma, K. P. (2015). Accumulation of trace metals in soil and trees by the highway passing through an ecological heritage area. *J. Environ. Res. Develop.* 9(03), 8.
- Dogan, Y., Unver, M. C., Ugulu, I., Calis, M., & Durkan, N. (2014). Heavy metal accumulation in the bark and leaves of *Juglans* regia planted in Artvin City, Turkey. *Biotechnology & Biotechnological Equipment*, 28(4), 643–649.
- Duhok Governorate Urban Planning Directorate. (2007). Duhok Master Plan Process. Duhok: kurdistan regional government. Ministers Council Ministry Of Municipalities General Directorate Of Urban Planning.
- Dzierżanowski, K., Popek, R., Gawrońska, H., Saebø, A., & Gawroński, S. W. (2011). Deposition of particulate matter of different size fractions on leaf surfaces and in waxes of urban forest species. *International Journal of Phytoremediation*, *13*(10), 1037–1046.
- EPA. (2000). Cadmium Compound. Retrieved from United States
   Environmental Protection Agency website: https://www.epa.gov/sites/production/files/2016-09/documents/cadmium-compounds.pdf
- Fahr, M., Laplaze, L., Bendaou, N., Hocher, V., El Mzibri, M., Bogusz, D., & Smouni, A. (2013). Effect of lead on root growth. *Frontiers in Plant Science*, 4, 175.
- Farid, G. (2015). Heavy Metals (Cd, Ni and Pb) Contamination of Soils, Plants and Waters in Madina Town of Faisalabad Metropolitan and Preparation of Gis Based Maps. *Advances in Crop Science and Technology*, 04(01).
- Flora, G., Gupta, D., & Tiwari, A. (2012). Toxicity of lead: a review with recent updates. Interdisciplinary toxicology. *Interdisciplinary Toxicology*, 5(2), 47–58.
- Gjorgieva Ackova, D. (2018). Heavy metals and their general toxicity for plants. *Plant Science Today*, 5(1), 14.
- Gjorgieva Ackova, D., Kadifkova-Panovska, T., Baceva, K., & Stafilov, T. (2010). Some Toxic and Essentials Metals in Medicinal Plants growing in R. Macedonia. *American-Eurasian Journal of Toxicological Sciences*, 2(1), 57-61.
- Gustafsson, M. (2018). Review of Road Wear Emissions. In Non-Exhaust Emissions (pp. 161–181).
- Han, R., Li, H., Li, Y., Zhang, J., Xiao, H., & Shi, J. (2006). Biosorption of copper and lead ions by waste beer yeast. *Journal of Hazardous Materials*, 137(3), 1569–1576.

- Harish, M. (2012). A study on air pollution by automobiles in bangalore city. *Management research and practice*, 4(3), 12.
- Hayes, A. W. (2007). Principles and methods of toxicology. Crc Press.
- Helm, J. (2002). Forest terminology in relation to societal change and decision making. In: Kaennel Dobbertin M, Prüller R (eds) Forest terminology: living expert knowledge. How to get society to understand forest terminology.
- Herath, D., Pitawala, A., Gunatilake, J., & Iqbal, M. C. M. (2018). Using multiple methods to assess heavy metal pollution in an urban city. *Environmental Monitoring and Assessment*, 190(11), 657.
- Hernandez, J. G. V., Pallagst, K., & Hammer, P. (2018). Urban green spaces as a component of an ecosystem functions, services, users, community involvement, initiatives and actions. *International Journal of Environmental Sciences and Natural Resources*, 8(1).
- Huntzicker, J. J., Davidson, C. I., & Friedlander, S. K. (1974). Flow of trace elements through the Los Angeles Basin: Zn, Cd, and Ni. Unknown Conference.
- Janger, J. (2012). Bioaccumulation of heavy metals (Pb, Cd, Cu, and Zn) in soil and roadside plants grown adjacent to Duhok highway and Ibrahim Khalil roadway. (Unpublished). College of education, University of Zakho, Duhok.
- Järup, L. (2003). Hazards of heavy metal contamination. British Medical Bulletin, 68(1), 167–182.
- Järup, L., & Åkesson, A. (2009). Current status of cadmium as an environmental health problem. *Toxicology and applied pharmacology*, 238(3), 201-208.
- Jassim, H. M., Ibraheem, F. H., Ali, B. F., & Al-Hamdawi, A. H. G. (2019). Automobiles' Gasoline Pollution Issues in Iraqi Kurdistan Region (KRI). Retrieved February 18, 2019, from Research gate website: https://www.researchgate.net/publication/330959119
- Jassim, H. M., Ibraheem, F. H., & Zangana, B. F. A. (2014). Environmental issues caused by the increasing number of vehicles in Iraq. WIT Transactions on Ecology and The Environment, 186.
- Jassim, H. M., Kurdi, Y. A. A., & Al-nida, F. H. I. (2013). Pollution Issues in Iraqi Kurdistan Region. *International Journal of Engineering Trends and Technology (IJETT)*, 4(4).
- Kabata-Pendias, A., & Pendias, H. (2001). Trace Elements in Soils and Plants Third Edition (Third edition). *Boca: CRC Press.*
- Khan, S., Khan, M. A., & Rehman, S. (2011). Lead and Cadmium Contamination of Different Roadside Soils and Plants in Peshawar City, Pakistan. *Pedosphere*, 21(3), 351–357.
- Khattak, M. I., & Jabeen, R. (2012). Detection of heavy metals in leaves of Melia azedarach and Eucalyptus citriodora as biomonitring tools in the region of quetta valley. 44(2), 7.
- Khorshid, M. S. H., & Thiele-Bruhn, S. (2016). Contamination status and assessment of urban and non-urban soils in the region of Sulaimani City, Kurdistan, Iraq. *Environmental Earth Sciences*, 75(16), 1171.

- Koeppe, D. E. (1981). Lead: understanding the minimal toxicity of lead in plants. In *Effect of heavy metal pollution on plants* (pp. 55–76). Springer.
- Konijnendijk, C. C. (2018). The Fruitful Forest. In *The Forest and* the City (pp. 51–65). Springer.
- Konijnendijk, C., & Gauthier, M. (2006). Urban forestry for multifunctional urban land use. *Cities Farming for the Future*. Urban Agriculture for Sustainable Cities, RUAF Foundation, IDRC and IIRR, 411–442.
- Kuklová, M., Hniličková, H., Hnilička, F., Pivková, I., & Kukla, J. (2019). Impact of expressway on physiology of plants and accumulation of risk elements in forest ecosystems. *Plant, Soil and Environment*, 65(1), 46–53.
- Kurdistan Regional Government, Ministry of Planning. (2012).
   Regional Development Strategy for Kurdistan Region 2013-2017.
- Liu, Y.-J., Zhu, Y.-G., & Ding, H. (2007). Lead and cadmium in leaves of deciduous trees in Beijing, China: Development of a metal accumulation index (MAI). *Environmental Pollution*, 145(2), 387–390.
- Lombi, E., Zhao, F. J., Dunham, S. J., & McGrath, S. P. (2001).
   Phytoremediation of Heavy Metal–Contaminated Soils: Natural Hyperaccumulation versus Chemically Enhanced Phytoextraction. J. Environ. Qual., 30, 8.
- Mahurpawar, M. (2015). Effects of heavy metals on human health. International Journal of Research Granthaalayah, 7.
- Majid, S. N. (2011). Valuation of ambient air pollution: a study of some urban areas in Sulaimani City and its surrounding/Kurdistan Region of Iraq (*Dissertation*). A Dissertation Submitted to the Council of the Faculty of Agriculture Sciences/University of Sulaimani In Partial Fulfillment of the Requirement for the Degree of Doctor of Philosophy In Environmental Science (Air Pollution), Sulaimani.
- Mansour, R. S. (2014). The pollution of tree leaves with heavy metal in Syria. *International Journal of ChemTech Research*, 6(4), 2283-2290.
- Markert, B. (1995). Sample preparation (cleaning, drying, homogenization) for trace element analysis in plant matrices. *Science of the Total Environment*, *176*(1–3), 45–61.
- Maret, W., & Moulis, J. M. (2013). The bioinorganic chemistry of cadmium in the context of its toxicity. In Cadmium: *From toxicity to essentiality* (pp. 1-29). Springer, Dordrecht.
- Markus, J. A., & McBratney, A. B. (1996). An urban soil study: heavy metals in Glebe, Australia. *Soil Research*, 34(3), 453–465.
- Martens, D. C., & Lindsay, W. L. (1990). Testing soils for copper, iron, manganese, and zinc. *Testing Soils for Copper, Iron, Manganese, and Zinc.*, 229–264.
- Miller, R. W., Hauer, R. J., & Werner, L. P. (2015). Urban forestry: planning and managing urban greenspaces. Waveland press.
- Mohammed, A. O. (2013). Evalution of Multi-Story Housing Projects in the Context of Sustainability The City of

Duhok.pdf. Faculty of Engineering and Applied Science School of Planning, Duhok.

- Motto, H. L., Daines, R. H., Chilko, D. M., & Motto, C. K. (1970). Lead in soils and plants: its relation to traffic volume and proximity to highways. *Environmental Science & Technology*, 4(3), 231–237.
- Muhamed, H., Youssef, S., Mustafa, A., Suliman, H., Abdulqader, A., Mohammed, H., & Michalet, R. (2018). Natural regeneration of Pinus brutia Ten. in a recreational public forest in Zawita-Kurdistan region, Iraq. Springer Berlin Heidelberg, Journal of Forestry Research, 1–9.
- Muller, N., Werner, P., & Kelcey, J. G. (2010). Urban Biodiversity and Design (Conservation Science and Practice). West Sussex: Blackwell Publishing.
- Mustafa, Y. T., Ali, R. T., & Saleh, R. M. (2012). Monitoring and evaluating land cover change in the Duhok city, Kurdistan region-Iraq, by using remote sensing and GIS. *International Journal of Engineering Inventions*, 1(11), 28–33.
- NCCI (2015). NCCI, NGO coordination committee for Iraq. Dohuk Governorate Profile. From: https://www.ncciraq.org/images/infobygov/NCCI\_Dohuk\_G overnorate\_Profile.pdf
- Ndiokwere, C. L. (1984). A study of heavy metal pollution from motor vehicle emissions and its effect on roadside soil, vegetation and crops in Nigeria. *Environmental Pollution Series B, Chemical and Physical*, 7(1), 35–42.
- Nilsson, K., Randrup, T. B., & Wandall, B. M. (2001). Trees in the urban environment. *The Forests Handbook: An Overview of Forest Science*, 1, 347–361.
- Nowak, D. J. (2006). Institutionalizing urban forestry as a "biotechnology" to improve environmental quality. Urban Forestry & Urban Greening, 5(2), 93–100.
- Omer, W. M. (2015). The Effect of Urban Growth Management on the Implementation of City Master Plan: Duhok Master Plan as a Case Study. School of Planning, University of Duhok.
- Onder, S., Dursun, S., Gezgin, S., & Demirbas, A. (2007). Determination of Heavy Metal Pollution in Grass and Soil of City Centre Green Areas (Konya, Turkey). Polish Journal of Environmental Studies. 16(1), 10.
- Organization (WHO), (1996). Permissible limits of heavy metals in soil and plants. *Geneva, Switzerland: Author*.
- Orisakwe, O. E. (2012). Other heavy metals: antimony, cadmium, chromium and mercury. *In Toxicity of building materials* (pp. 297-333). Woodhead Publishing.
- Pauleit, S. (2003). Urban street tree plantings: identifying the key requirements. *Proceedings of the Institution of Civil Engineers - Municipal Engineer*, 156(1), 43–50. https://doi.org/10.1680/muen.2003.156.1.43
- Popescu, C. G. (2011). Relation between vehicle traffic and heavy metals content from the particulate matters. *Romanian Reports in Physics*, 63(2), 471–482.
- Pulford, I., & Watson, C. (2003). Phytoremediation of heavy metalcontaminated land by trees—a review. *Environment International*, 29(4), 529–540. https://doi.org/10.1016/S0160-4120(02)00152-6

- Rajé, F., Tight, M., & Pope, F. D. (2018). Traffic pollution: A search for solutions for a city like Nairobi. *Cities*, 82, 100–107.
- Rajeswari, T. R., & Sailaja, N. (2014). Impact of heavy metals on environmental pollution. *Journal of Chemical and Pharmaceutical Sciences*, 3, 175–181.
- Rouquette, J. R., Dallimer, M., Armsworth, P. R., Gaston, K. J., Maltby, L., & Warren, P. H. (2013). Species turnover and geographic distance in an urban river network. *Diversity and Distributions*, 19(11), 1429–1439.
- Sæbø, A., Popek, R., Nawrot, B., Hanslin, H. M., Gawronska, H., & Gawronski, S. W. (2012). Plant species differences in particulate matter accumulation on leaf surfaces. *Science of the Total Environment*, 427, 347–354.
- Salbitano, F., Borelli, S., Conigliaro, M., & Yujuan, C. (2016). Guidelines on urban and peri-urban forestry. FAO.
- Sawidis, Tetal, Chettri, M. K., Papaioannou, A., Zachariadis, G., & Stratis, J. (2001). A study of metal distribution from lignite fuels using trees as biological monitors. *Ecotoxicology and Environmental Safety*, 48(1), 27–35.
- Sawidis, Thomas, Krystallidis, P., Veros, D., & Chettri, M. (2012). A Study of Air Pollution with Heavy Metals in Athens City and Attica Basin Using Evergreen Trees as Biological Indicators. *Biological Trace Element Research*, 148(3), 396– 408.
- Shahbaz, S. E. (2010). Trees and Shrubs, A field guide to the trees and shrubs of Kurdistan region of Iraq. *Journal of University* of Duhok.
- Sharma, D., & Paul, Y. (2013). Preliminary and Pharmacological Profile of Melia azedarach L.: An Overview. *Journal of Applied Pharmaceutical Science*, 3(12), 6.
- Singh, N., Pandey, V., Misra, J., Yunus, M., & Ahmad, K. J. (1997).
   Atmospheric lead pollution from vehicular emissions– measurements in plants, soil and milk samples. *Environmental Monitoring and Assessment*, 45(1), 9–19.
- Sulaiman, F. R., & Hamzah, H. A. (2018). Heavy metals accumulation in suburban roadside plants of a tropical area (Jengka, Malaysia). *Ecological Processes*, 7(1), 28.
- Tchounwou, P. B., Yedjou, C. G., Patlolla, A. K., & Sutton, D. J. (2012). Heavy Metal Toxicity and the Environment. In A. Luch (Ed.), *Molecular, Clinical and Environmental Toxicology* (Vol. 101, pp. 133–164).
- Townsend, C. C., & Guest, E. (1966). Flora of Iraq,. Baghdad: Ministry of Agriculture and Agrarian Reform, 2(8).
- Viippola, V., Whitlow, T. H., Zhao, W., Yli-Pelkonen, V., Mikola, J., Pouyat, R., & Setälä, H. (2018). The effects of trees on air pollutant levels in peri-urban near-road environments. *Urban Forestry & Urban Greening*, *30*, 62–71.
- Weber, N., Haase, D., & Franck, U. (2014). Zooming into temperature conditions in the city of Leipzig: How do urban built and green structures influence earth surface temperatures in the city? *Science of The Total Environment*, 496, 289–298.
- WHO. (1996). Trace elements in human nutrition and health. World Health Organization.

- Wilcke, W., Müller, S., Kanchanakool, N., & Zech, W. (1998).
   Urban soil contamination in Bangkok: heavy metal and aluminium partitioning in topsoils. *Geoderma*, 86(3–4), 211– 228.
- Wolf, K. L. (2003). Ergonomics of the city: Green infrastructure and social benefits. Engineering Green: Proceedings of the 11th National Urban Forest Conference. Washington DC: American Forests, 115.
- World Population Review. (2019). Population of Cities in Iraq (2019). Retrieved February 20, 2019, from http://worldpopulationreview.com/countries/iraqpopulation/cities/
- Xiong, X., Yanxia, L., Wei, L., Chunye, L., Wei, H., & Ming, Y. (2010). Copper content in animal manures and potential risk of soil copper pollution with animal manure use in agriculture. *Resources, Conservation and Recycling*, 54(11), 985–990.
- Young, R. F. (2011). Planting the living city: Best practices in planning green infrastructure—Results from major us cities. *Journal of the American Planning Association*, 77(4), 368– 381.
- Zhou, J., Du, B., Wang, Z., Zhang, W., Xu, L., Fan, X., Zhou, J. (2019). Distributions and pools of lead (Pb) in a terrestrial forest ecosystem with highly elevated atmospheric Pb deposition and ecological risks to insects. *Science of The Total Environment*, 647, 932–941.

					Cd		Cu	
Site	Latitude	Longitude	Pl	o Soil		soil	leaves	soil
Cito	Lando	Longhado	104700	0011	Leaves	001	louvee	
Highway 1 (HW1)	N36 50' 48.390"	E43 01' 47.26"	58.21	99.62	3.66	1.41	6.37	33.64
Highway 2 (HW2)	N36 50' 51.38"	E43 0' 56.79"	120.75	99.98	9.01	4.52	15.12	55.9
Highway 3 (HW3)	N36 50' 45.605"	E042 59' 05.535"	12.13	80.35	1.58	2.54	10.96	81.1
Highway 4 (HW4)	N36 51' 30.97"	E042 58' 35.52"	11.83	89.04	1.41	1.52	31.37	54.4
Highway 5 (HW5)	N36 51' 18.754"	E042 57' 06.320"	11.55	55.14	1.34	0.6	32.76	40.5
Highway 6 (HW6)	N36 51' 22.90"	E042 56' 11.01"	8.29	64.36	0.97	1.17	15.37	59.7
Highway 7 (HW7)	N36 51' 03.359"	E 042 57' 37.246"	72.38	99.89	6.97	1.49	11.34	44.
Peri-urban 1 (PU1)	N36 52' 48.69"	E042 56' 07.268"	12.71	11.96	0.88	3.2	18.65	54.8
Peri-urban 2 (PU2)	N36 50' 41.084"	E 043 00' 15.90"	12.26	8.72	0.84	1.28	10.46	34.0
Peri-urban 3 (PU3)	N36 52'42. 305"	E042 57' 16.784"	2.94	4.07	1.57	1.24	30.31	45.2
Peri-urban 4 (PU4)	N36 50' 44.078"	E042 59' 40.746"	7.02	4.65	2.12	1.17	29.18	36.
City Center 1 (CC1)	N36 51' 44.338"	E042 59' 44.276"	11.25	48.28	1.24	1.48	8.44	55.9
City Center 2 (CC2)	N36 51' 49.529"	E042 59' 48.217"	73.43	18.45	4.86	5.64	20.79	78.8
City Center 3 (CC3)	N36 51' 58.689"	E042 59' 41.529"	46.1	14.85	3.9	1.46	8.44	55.4
Control 1 (CL1)	N36 53' 52.864"	E43 8' 50.763"	5.01	6.33	0.46	0.40	6.05	12.6
Control 2 (CL2)	N37 00' 06.248"	E043 13' 00.263"	3.25	5.49	0.26	0.22	5.19	21.6
Control 3 (CL3)	N36 52' 19"	E43 7' 34.05"	4.98	4.33	0.56	1.14	5.99	12.8

#### Table (1);- The value of heavy metals in *P. brutia* tree leaves and in soil

Site categories	Pb		Cd		C	u
	Pinus	Soil	Pinus	Soil	Pinus	Soil
Control (CL)	4.42	6.66	0.43	0.86	5.74	20.54
Puri-urban (PU)	8.74	7.36	1.36	1.73	22.15	42.69
City Center (CC)	43.60	27.20	3.36	2.86	12.56	63.42
Highway (HW)	42.17	84.06	3.57	1.90	16.62	52.86

Table (2):- The average of Heavy metals in Pinus brutia leaves and soil at different site categories

**Table (3):** approximate concentrations of Trace elements in mature leaf tissue generalized for various species (Kabata-Pendias & Pendias, 2001)

Element	Deficient (if less than the stated amounts of essential elements)	Sufficient or normal	Excessive or Toxic	Tolerable in Agronomic Crops
Pb	-	5-10	30-300	0.5-10
Cd	-	0.05-0.2	5-30	0.05-0.5
Cu	2-5	5-30	20-100	5-20

Table (4): WHO permissible limits of heavy metals in soil

Elements	Target value of soil (mg.kg <sup>-1</sup> )		
Pb	85		
Cd	0.8		
Cu	36		

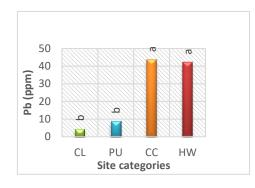


Fig. (1a): concentration of Pb rate in leaves of *P. brutia* in both urban and natural area (Highway, City Center, Periurban and Control area)

The letter a, and b, indicate the different between the categories according to Student-Newman-Keuls (SNK) test

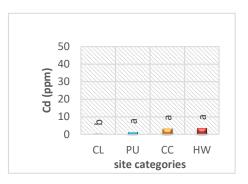


Fig. (1b): Concentration of Cd rate in leaves of *P. brutia* in both urban and natural area (Highway, City Center, Periurban and Control area)

The letter a and b indicate the differences between the categories according to Student-Newman-Keuls (SNK) test

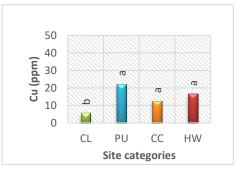


Fig. (1C): Concentration of Cu rate in leaves of *P. brutia* in both urban and natural area (Highway, City Center, Peri-urban and Control area)

The letter  $a\ and\ b\ indicate$  the differences between the categories according to Student-Newman-Keuls (SNK) test

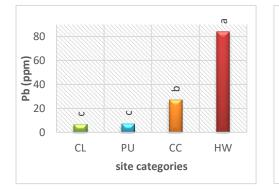
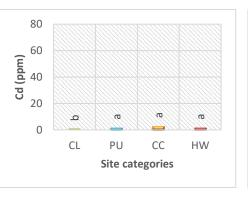


Fig. (2 a): concentration of Pb rate in soil in both urban and natural area (Highway, City Center, Periurban and Control area)

The letter b and c indicate the different between the categories according to Student-Newman-Keuls (SNK) test



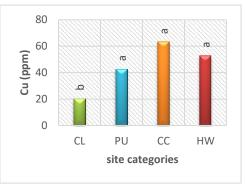


Fig. (2 b): concentration of Cd rate in soil in both urban and natural area (Highway, City Center, Periurban and Control area)

The letter a and b indicate the different between the categories according to Student-Newman-Keuls (SNK) test

Fig. (2 c): concentration of Cu rate in soil in both urban and natural area (Highway, City Center, Periurban and Control area)

The letter b and a indicate the different between the categories according to Student-Newman-Keuls (SNK) test

Journal of University of Duhok., Vol. 22, No.1 (Agri. and Vet. Sciences), Pp 332-346, 2019 https://doi.org/10.26682/avuod.2019.22.1.31





Fig. (3): location of taken samples from different locations

ڤهکۆلینا کومبوونا کانزایێن قوڕس د دارا کاژێ دا ل جهێن شارستانی ل پارێزگهها دهوك, هەرێما کوردستانێ, عێراق

# پوخته :

شارستانی یا ھەقچەرخا جیھانی گەلەك ھەڤركیێن ژینگەھی یەیدا دكەت كو كاریگەریێن دژوار ل سەر تەندروستيا مرۆڤى ھەنە, بو نموونە: دەركرنا وان ماددێن د بنە ئەگەرێ پيس بوونا ھەواى. ل ڤان روژان دا ل هەرێما کوردستانێ پرانيا باژێران د پێژڤەچوونەکا شارستانيا ب لەز دانە, ب ڤى رەنگى, د ئەنجام دا کاريگەريێ ل كوالێتيا ژينگەھا شارستانى دكەت ب رێكا بلند بوونا ئاستێ پيس بوونا ھەواى. سەرەراى ڤێ چەندێ, ھەردوو جڤاکێن زانستی و سیاسیێن خودان بریار سهرنجهکا کێم ههیه ل دور رولێ داروباران ل سهر کانزایێن قورس کو نیشاندەرێن بايولوجی نه يێن پيس بوونا هەوای. ژ بەر وێ يەکێ, ئارمانجا سەرەکی د ڨێ ڤەکولينێ دا هەڵسەنگاندنەكە بو كانزايێن قورس كو ب چ رەنگ بەلاڤ بووينە د ناڤ جهێن شارستانيێن جياواز دا, ھەروەسا دوپاتکرنا رولێ گرنگێ دارستانێن باژێری په ل سهر باشکرنا تهندروستيا مروڤان ل پارێزگهها دهوکێ. چهند کانزایێن قورس (قورقوشم, کادمیۆم و مس) هاتنه ههڵسهنگاندن, کوم ببون ب رێکا بهلگێن داروبارێن (کاژاێن) باژێری ئەوێن ل زور جهان شین بوین یان هاتینه چاندن. جه هاتنه دەستنیشانکرن ل گور فان چینا: سەنتەرێ باژێړی, رێکێن گشتی, جهێن نیڤ شارستانی و دهڤهرێن سروشتی. بو دیاریکرنا کوومکرنا کانزایێن قورس دناڤ ئاخي و بەلگان دا پروتوكولا (مارتن و ليندزى, 1990) ھاتە ب كارئينان. ئەنجاميّن مە ھاتنە دياركرن كو دارا كاژێ يا سەركەفتى يە بو كومكرنا كانزايێن قورس ل دەقەرێن شارستانى يێن دھوكێ. سەرەراى ڤێ چەندێ ژى, بهلگێن دارا يتر ژ ئاخێ کانزايێن قورس کوم د کهن و بخو د کێشن. ههروهسا هاته ديارکرن کو ئاستێن بلند يێن کانزايٽن قورس د ناڤ ئاخێ و بهلگێن دارا دا ل جهێن زێده شارستانييهت و قهرهباڵغ ههنه. تشتێ ههره باڵکێش، کانزایێن قورس ئەوێن هاتینه ڤەکولین د ناڤا جۆرێن دارا و ئاخێ دا, رێژەیا وان ل سەر مەودایێن باش (نە د رێزێن نورمال) دا بوون ل زوربهی جهێن شارستانی, ب تايبهت ل سهر رێکێن سهرهکی و سهنتهرێ باژێری دا. د ڤێ مژارێ دا, جهێن کهسك ب گشتی, و هێلێن کهسکاتيێ ب تايبهتی, د بنه پارچێن پێتفی د ههر جوره ديزاينهکا شارستانی دا. هەرچاوا بیت, خاندن و ڤەکولینێن زێدەتر دڤێت بهێنه ئەنجام دان بو دیارکرنا کاریگەریێن جورێن دی يێن داروبارا وەك كومكەرێن كانزايێن قورس داكو بهێنه دابينكرن ل جهێن باژێر لێ دهێنه ئاڤاكرن بو كومكرن و گرتنا کانزایێن قورس و کێم کرنا ئاستێ پیس بوونا ههوای ل باژێرێ دهوکێ.

Journal of University of Duhok., Vol. 22, No.1 (Agri. and Vet. Sciences), Pp 332-346, 2019 https://doi.org/10.26682/avuod.2019.22.1.31

قياس التراكم الحيوي للعناصر الثقيلة قي أوراق شجرة الصنوبر فى محافظة دهوك – أقليم كردستان العراق

#### الخلاصة

المدن المعاصرة لها تداعياتها فى خلق مشاكل و أزمات ومن أهمها التلوث البيئى واللذى بدوره يأثر بشكل سلبى على صحة المواطن و سلامته مثل التلوث الناجم عن عوادم ألسيارات. حاليماً, إن التطور العمراني الملحوظ والسريع لمعظم مدن إقليم كوردستان بدأ يؤثر بشكل سلبى على نوعية الهواء بسبب زيادة نسبة تلوث. مما زاد من هذه النسبة, قلة اللأهتمام بالتشجير في المدن من قبل الجهات المختصة العلمية منها و الأدارية. الهدف الرئيسي من هذا البحث هو معرفة كيفية انتشار و تركيز العناصر الثقيلة فى مختلف المناطق السكنية و كذلك التركيز على مدى أهمية تشجير المدن من أجل تحسين حياة و صحة المواطنين فى محافظة دهوك بشكل خاص و في باقي المحافظات بشكل عام. يُقيم البحث الحالي كمية تراكم بعض العناصر الثقيلة التي تم إختيارها (رصاص و كادميوم و نحاس) على أوراق أشجار الصنوبر. حيث تم اخذ عينات عشوائية من أوراق أشجارالصنوبر و التربة من مناطق مختلفة. و بخصوص الأماكن التي تم اخذ العينات منها هي: وسط المدينة, الشوارع الرئيسية, أطراف المدينة, و المناطق الطبيعية. تم الاعتماد على بروتوكول (مارتينز و ليندزى, 1990) لتحديد كمية تراكم العناصر الثقيلة في التربة و الأوراق. لقد بينت نتائج الفحوصات و البحث أن شجرة الصنوبر هي من الأشجار الناجحة و المعتمدة لامتصاص العناصر الثقيلة في مناطق محافظة دهوك. واحدة من النقاط الجديرة بالذكر التى لوحظت خلال البحث هى أن أوراق الأشجار لها قابيلة أكبر و أكثر فى امتصاص و تراكم العناصر الثقيلة ا مقارنة بالتربة. علاوة على ذلك, أشارت عينات أوراق أشجار الصنوبر و التربة في المناطق المزدحمة الى نسب عالية من العناصر الثقيلة الممتصة مقارنة مع المناطق الأخرى ذات الكثافة الأقل نسبياً. و من المثير للأهتمام, دلت العناصر الثقيلة التى تم اختيارها فى هذا البحث من مختلف أنواع الاشجار و التربة على نسب عالية جدا و التى تعتبر فوق خط الآمن في معظم مناطق المحافظة و بالأخص في وسط المدينة و الشوارع الرئيسية. في هذا الصدد, يجب الأخذ بعين الاعتبار المسطحات الخضراء بشكل عام و الحزام الأخضر بشكل خاص من العوامل الرئيسية و المهمة في أي مشروع تشجير مدنى. في النهاية, يتطلب اجراء المزيد من البحوث و الدراسات الاضافية لتبين مدى أهمية و فعالية الاشجار الأخرى فى امتصاص العناصر الثقيلة. و ذلك من أجل زراعة و غرس هذه الاشجار في المناطق ذات نسب عالية من العناصر الثقيلة لأمتصاصها و تقليل نسبة تلوث الهواء في محافظة دھوك.